

Township of Adelaide Metcalfe Official Plan Review

Discussion Paper: Agriculture Policies

December 2023

Table of Contents	
INTRODUCTION	
POLICY CONTEXT	2
Provincial Policy Statement (2020)	2
OMAFRA's Guidelines on Permitted Uses in Ontario's Prime Agricultural Areas	3
County of Middlesex Official Plan	3
Adelaide Metcalfe Official Plan	3
TOPICS OF INTEREST	5
Balancing Growth	5
On- Farm Diversified Uses	5
Agriculture-Related Uses	5
Consents in Agricultural Areas	6
Minimum Distance Separation	7
Alternative Housing Options in Agricultural Areas	7
Housing for Farm Labour	8
Manure, Biosolids and Septage	8
Definitions	8
RECOMMENDATIONS AND NEXT STEPS	9

INTRODUCTION

Agriculture is a longstanding economic backbone within the Township of Adelaide Metcalfe. There are approximately 212 farms located in the Township, which account for approximately 55,000 acres of land that is actively farmed today. The Township's land base is primarily comprised of prime agricultural lands, which support the growing of major field crops including corn, soybeans and wheat, a robust livestock industry, among other existing agricultural uses across the Township. While the Township's agricultural land base remains strong, prime agricultural land is a non-renewable resource comprising less than 5% of Ontario's total land base. It is therefore vital that the Township implement and maintain a balanced approach to addressing population and employment growth, while continuing to prioritize the protection of the Township's agricultural lands over the long term.

This discussion paper has been prepared to provide members of Council and the public with information related to the current agricultural policy framework to be considered during the Township's Official Plan Review. This paper also highlights topics of interest related to agricultural policies that have been identified through consultation with council, staff and members of the public. Finally, this discussion paper concludes with recommendations and next steps.


POLICY CONTEXT

Agricultural planning policies that will inform the policies of the Adelaide Metcalfe Official Plan come from the direction of the Province through the Provincial Policy Statement and the County of Middlesex through the County's Official Plan. Additionally, these policies are informed by other sources including the Ontario Ministry of Agriculture, Food and Rural Affair's (OMAFRA) *Guidelines on Permitted Uses in Prime Agricultural Areas.*

Provincial Policy Statement (2020)

The Provincial Policy Statement (PPS) issued under the Planning Act, lays out the foundation for land use planning in Ontario with respect to matters of provincial interest. The policies that are set out in the PPS pertain to building strong and healthy communities, the wise use and management of resources, and protecting public health and safety. As an implementation vehicle for the policies of the PPS, the Adelaide Metcalfe Official Plan is required to be consistent with the PPS.

Agriculture is identified as a matter of provincial interest as it is a major component of Ontario's economy and contributes to the quality of life for Ontarians. In regard to agriculture, the PPS states *"Prime agricultural areas shall be protected for long-term use for agriculture"*.



The policies of the PPS require planning authorities to designate prime agricultural areas and specialty crop areas. In the County of Middlesex, all land outside of settlement areas is designated Agricultural Area and these lands are considered Prime Agricultural Areas as defined by the PPS. The PPS permits a range of uses in Ontario's prime agricultural areas: agricultural uses, agriculture-related uses and on-farm diversified uses. The PPS also directs that all types, sizes and intensities of agricultural land uses and normal farm practices are to be promoted and protected within prime agricultural areas.

OMAFRA's Guidelines on Permitted Uses in Ontario's Prime Agricultural Areas

OMAFRA's Guidelines on Permitted Uses in Ontario's Prime Agricultural Areas further elaborates on the policies and definitions of the PPS as they relate to agriculture. The guidelines are meant to complement, be consistent with, explain the intent of the PPS policies and definitions and are intended to assist with the consistency of municipal approaches related to agriculture throughout Ontario. The guideline explores the three types of permitted uses within prime agricultural areas:

- Agricultural uses
- Agriculture-related uses
- On-farm diversified uses

The guideline provides examples of each of the three types of permitted uses in addition to the PPS criteria for permitted uses and speaks to the scale at which each type of permitted use can exist. The guideline serves as an important tool for municipalities when amending and creating policies regarding the permitted uses in prime agricultural areas.

County of Middlesex Official Plan


The County of Middlesex Official Plan directs land use planning policy on a broad basis and is intended to provide a foundation to guide local municipalities in the development of their Official Plans and Zoning By-laws. The County's current Official Plan was approved with modifications by the Province on July 7, 2023, following the County Official Plan update.


The County Official Plan contains agricultural policies regarding resource management, growth management and includes detailed land use policies for Agricultural Areas. As mentioned, the County's Official Plan indicates that all land within Middlesex, other than land identified as Settlement Areas, is designated Agricultural Area and is considered Prime Agricultural Areas as

defined by the PPS. As such, agriculture plays an important role in the County. The County's Official Plan also requires local Official Plans to further identify specific land uses, including agriculture. It will be necessary to ensure that the policies within the Adelaide Metcalfe Official Plan are in conformity with the County's Official Plan, as it is a requirement under the Planning Act.

Adelaide Metcalfe Official Plan

Adelaide Metcalfe's Official Plan provides comprehensive policies for the agricultural areas within the Township. The plan recognizes agriculture as the predominant land use and identifies the protection of the agricultural land base as a matter of primary importance for the maintenance of the economic and social fabric of the community. As shown on **Figure 1**, areas designated Agricultural Areas comprise the majority of the Township.





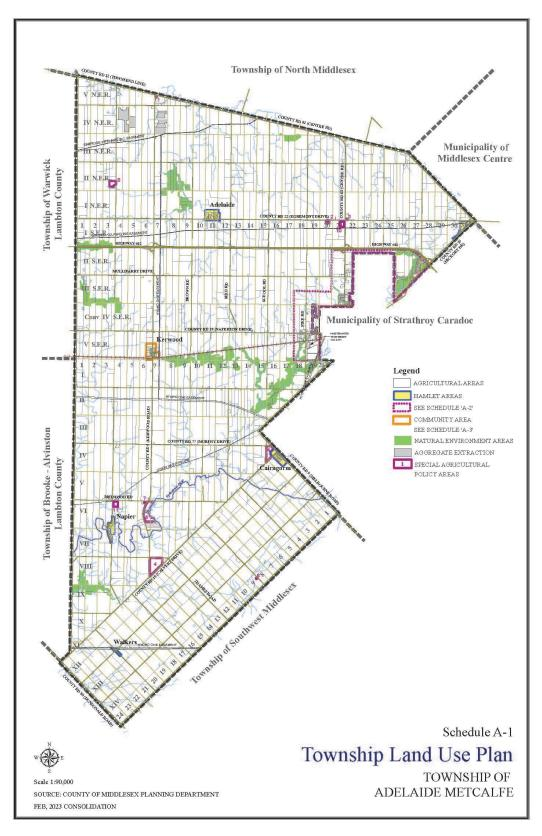


Figure 1

TOPICS OF INTEREST

This section explores topics of interest related to agricultural policies, including the review of current policies and new policies to be considered to help inform the Official Plan Review.

Balancing Growth

A primary area of focus identified through Council and public consultation to-date is how the Township should balance employment and population growth over the long-term, while considering the impact on the agricultural and natural environment systems. Consolidating employment lands and reallocating residentially designated lands to promote land use compatibility and the continued protection of agricultural lands are further discussed in the Employment and Housing Discussion Papers.

On- Farm Diversified Uses

On-Farm Diversified Uses (OFDUs) have been identified as a permitted use within Prime Agricultural Areas subject to criteria laid out in the PPS and in OMAFRA's Guidelines on Permitted Uses in Prime Agricultural Areas. Criteria for OFDUs include: the use being located on a farm, secondary to the principal agricultural use of the property; limited in area; includes but is not limited to home occupations, home industries, agri-tourism uses and uses that produce value-added agricultural products; and lastly the use must be compatible and must not hinder surrounding agricultural operations. OFDUs are an opportunity for farmers to diversify and supplement their income in addition to accommodating value-added and agri-tourism uses in prime agricultural areas. Examples of OFDUs include wine tasting, retail uses such as a farm market, value-added uses such as a cheese factory, and home industries such as the seasonal storage of boats or trailers.

As part of its Official Plan review, the County introduced new policies that reference OFDUs within the general policies to ensure consistency with the PPS. OFDUs are not currently referenced within the Township's Official Plan, although this review is an opportunity to set a policy framework for OFDUs to provide additional business opportunities for farmers and to ensure consistency with the PPS.

Agriculture-Related Uses

Another permitted use in prime agricultural areas identified by the PPS is agriculture-related uses (OMAFRA, 2014; MMAH, 2020). Agriculture-related uses are defined as "*farm-related commercial* and *farm-related industrial uses that are directly related to farm operations in the area, support* agriculture, benefit from being in close proximity to farm operations, and provide direct products and/or services to farm operations as a primary activity," (OMAFRA, 2014). The following criteria must be met in order for a use to qualify as an agriculture-related use:

- being a farm-related commercial or farm-related industrial use
- must be compatible with and must not hinder surrounding agricultural operations
- must be directly related to farm operations in the area, supports agriculture
- provides direct products and/ or services to farm operations as a primary activity

Examples of uses that could be considered agriculture-related include the processing of produce grown in the area, such as cider making, a flourmill, agricultural research centre, a farm equipment

repair shop, and a farmer's market that primarily sells produce grown in the area (OMAFRA, 2014).

As part of its Official Plan review, the County introduced new policies regarding agriculture-related uses to replace 'Farm-related commercial and industrial uses'. The Township Official Plan also touches on agriculture-related commercial and industrial uses, which share characteristics with agriculture-related uses. To ensure that Township's Official Plan is consistent with the PPS and in conformity with the County Plan, it will be prudent to add agriculture-related use policies to the Plan, including a definition of the term as well as the prescribed criteria.

Consents in Agricultural Areas

The PPS, the County Plan and the Township Plan include policies to ensure that newly created agricultural lots are the appropriate size for agricultural uses in the present and future. The PPS provides that lot creation in prime agricultural areas is discouraged and may only be permitted for agricultural uses, agricultural-related uses, a residence surplus to a farming operation, and infrastructure. The PPS also provides that the creation of new residential lots in prime agricultural areas are not permitted except in the case of a consent to sever a dwelling considered surplus to a farming operation as a result of farm consolidation (MMAH, 2020).

The County Official Plan states that non-farm related uses in agricultural areas have the potential to impair the effectiveness of agriculture operations. Further, scattered residential, commercial and industrial development may pose negative environmental impacts. To protect agricultural areas from non-agricultural uses, the County Plan provides that consents to dispose of a residence surplus to a farming operation may be permitted, subject to criteria, including the dwelling being built at least 10-years prior to the date of the application and provided that the new lot will be limited to a minimum size needed to accommodate the residential use and appropriate sewage and water services. The County Plan also prohibits consents on lands located within 300 metres of an active sand, gravel or quarry operation or open pit mining operation.

Consents regarding minor boundary adjustments for legal or technical reasons are also touched on in the County Plan, which states that they shall be considered provided that non-viable farm parcels are not created and no adverse impacts on agriculture are anticipated. The County Plan discourages consents for new farm lots where the result would be a farm lot that is less than 40 hectares in size. As part of its Official Plan Review, the County introduced a new policy that provides local municipalities with some flexibility when establishing minimum farm parcel size. The County Plan states that local municipalities may establish a different minimum farm parcel size through an amendment to the County Plan only where a study is carried out by the local municipality, with the guidance and assistance of the province, to demonstrate that a different farm parcel size is appropriate for the type of agricultural uses common to the local area, yet sufficiently large enough to maintain flexibility for future changes to the type or size of agricultural operations.

When considering applications for consents in agricultural areas, the Township Plan provides that regard shall be had for the need to discourage the fragmentation of farmland, agricultural capability of the land, the type of agricultural activity that is currently taking place and what is being proposed. Further, regard shall be had for the minimum farm parcel size, the proposed building envelope, private on-site sewage and water services, and a contingency area where applicable. Additional agricultural consent policies include consents involving minor boundary

adjustments, and for agricultural related commercial and industrial uses. It is noted that consents for the creation of a farm lot less than 40 hectares are discouraged by the Township Official Plan.

Consents to sever a dwelling considered surplus to a farming operation as a result of farm consolidation are common planning applications that go before Township Council. Surplus farm dwelling consents aim to assist farmers in expanding their operations while ensuring that the surplus dwelling, which may be viewed as a nuisance for a farmer to own and maintain, can be sold to another party. The Township Plan includes criteria that shall be satisfied in order to sever a dwelling from a farm. This includes:

- demonstration of farm consolidation (consolidation occurs or has occurred through the acquisition of an additional farm parcel)
- the farming operation consists of at least two farms (the farms can be located in separate municipalities and held in different ownership as long as it is demonstrated that the farms are operated as a single entity)
- demonstration that the dwelling is surplus to the needs of the farming operation
- the dwelling was built prior to the timeframe specified in the County Plan
- the dwelling has been deemed to be habitable for human occupancy
- the parcel that is being created is the minimum sized needed to accommodate the use and the required water and sanitary waste disposal system

These policies are being reviewed to ensure that they are clear and easily understood by members of the farm community and public. This may include further clarification of what farm consolidation means, what is required to demonstrate farm consolidation, as well as what is required to demonstrate that a dwelling is surplus to a farming operation. It may be beneficial to provide additional information to clarify the intention behind surplus farm dwelling consents and advise why they may or may not be permitted.

Minimum Distance Separation

The Minimum Distance Separation formulae is an important tool to help reduce incompatibility issues related to odour produced from livestock operations. The PPS requires new land uses such as the expansion of livestock facilities and the creation of new lots to comply with MDS formulae. The County Plan also includes recently revised policies regarding MDS that require agriculture-related uses and OFDUs to be located in conformity with MDS. Further, new proposals for non-agricultural uses in the agricultural area are to comply with the MDS formulae. The County Plan notes that local Official Plans must contain MDS implementation policies.

Similarly, the Township Plan requires development in agricultural areas, such as new or expanding livestock operations, to comply with MDS requirements. The Township Plan provides that the expansion or establishment of non-agricultural uses and the expansion or establishment of new livestock facilities shall meet the MDS formulae. Further, the plan provides that the Township's Zoning By-law shall contain the Minimum Distance Separation formulae.

Alternative Housing Options in Agricultural Areas

The County Official Plan provides policy direction that supports the creation of alternative housing options within the agricultural area in the form of Additional Residential Units (ARUs) and

temporary housing options in the form of garden suites, tiny homes and trailers. These additional housing types are subject to temporary use by-laws in accordance with Section 39 of the Planning Act. This is elaborated on in the Housing Discussion paper.

Housing for Farm Labour

The PPS and County Plan treat housing for full-time farm labour as an agricultural use when the size and nature of the operation requires additional employment. The County introduced updated policies in this regard through its Official Plan Review. Specifically, the County Plan provides that temporary or permanent residential units for farm labour are permitted if grouped with existing farm buildings. Further, the County Plan encourages local municipalities to include policies in their Official Plans that address additional considerations including demonstration of need, minimizing the loss of agricultural land, building size, adequacy of services, access, and Minimum Distance Separation.

To ensure that the Township's Official Plan is consistent with the PPS and in conformity with the County Plan, it will be prudent to address housing for farm labour through the Township's Official Plan Review. These policies will likely include prescribed criteria and a definition.

Manure, Biosolids and Septage

Through the Middlesex 2046 Official Plan Review, the County introduced policies that speak to manure, biosolids and septage. The County Official Plan encourages stewardship by landowners to support the wise management of agricultural and water resources and contribute to the protection, restoration and management of natural areas and the health and integrity of the environment through the safe and effective management of land-applied materials. Further stating that land application of manure, biosolids and septage shall adhere to the requirements of applicable legislation.

Regarding the storage of biosolids, similar to a traditional fertilizer, the County Official Plan states that the material shall be stored in a manner that ensures the protection of surrounding properties, watercourses and the environment, while mitigating conflicts with adjacent land uses. Further, the processing and or storage of predominantly non-agricultural source materials such as biosolids for the purpose of distribution are considered industrial uses and therefore subject to site plan control to mitigate land use conflicts, and address matters such as stormwater management, setbacks, screening and buffering.

To ensure that the Township's Official Plan is in conformity with the County Plan, it will be prudent to address policies related to manure, biosolids and septage through the Township's Official Plan Review. These policies will likely be very similar to those within the County Official Plan and may be included with a definition.

Definitions

The PPS and the County Official Plan contain several definitions related to agriculture that are new or have been revised. The definitions within the Township Plan should be updated to be consistent with the definitions within the PPS and the County OP. This includes definitions such as on-farm diversified uses, agriculture-related uses, a farm operation, etc.

RECOMMENDATIONS AND NEXT STEPS

This discussion paper has provided a background of the policies related to agriculture to help inform the draft policies for the Township of Adelaide Metcalfe Official Plan. The updates and revisions that may be required include the following:

- It is recommended that the Township Plan provide policy direction for on-farm diversified uses and agriculture-related uses. The home occupation policies within the Township Plan should also be reviewed and revised if required.
- It is recommended that agricultural consent policies, including policies for surplus farm dwellings, be reviewed and revised if necessary. Consent policies related to areas within 300m of aggregate extraction operations and quarries will be added.
- It is recommended that the MDS policies are reviewed and revised to ensure appropriate implementation of the tool.
- It is recommended that the definitions within the Township Plan are revised if necessary and include new definitions that are laid out in the PPS and within the County Plan.